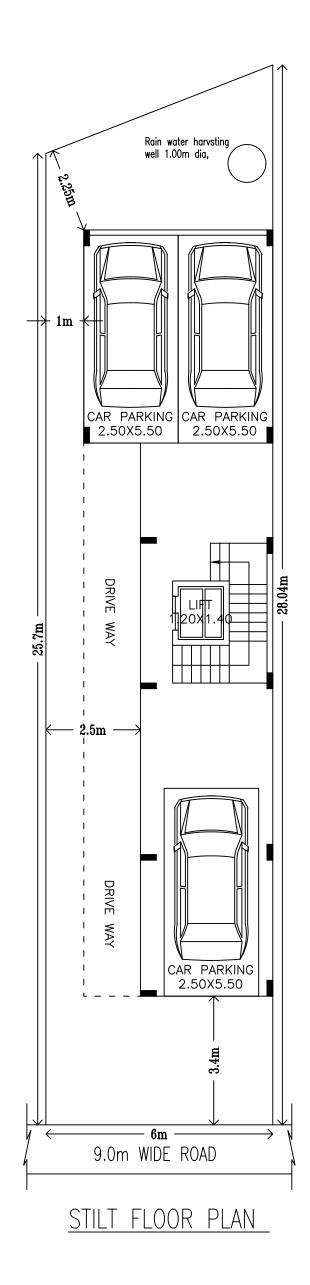
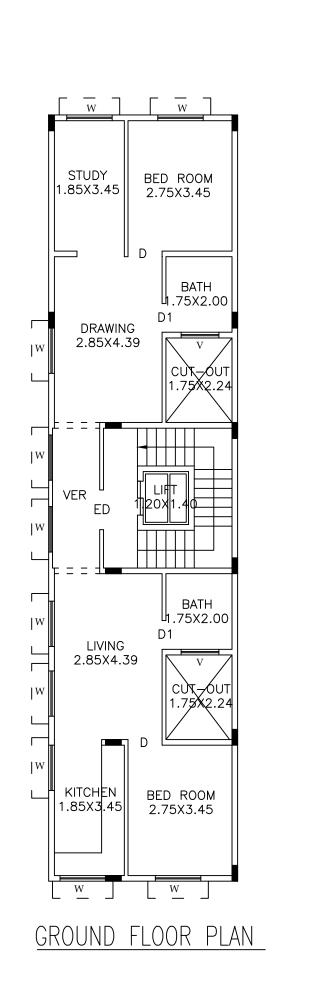
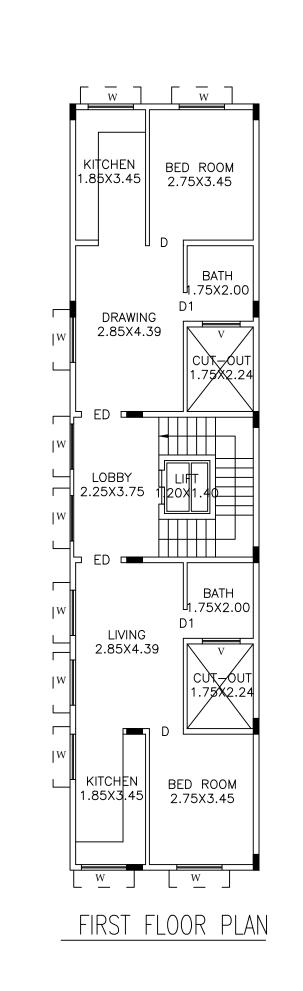


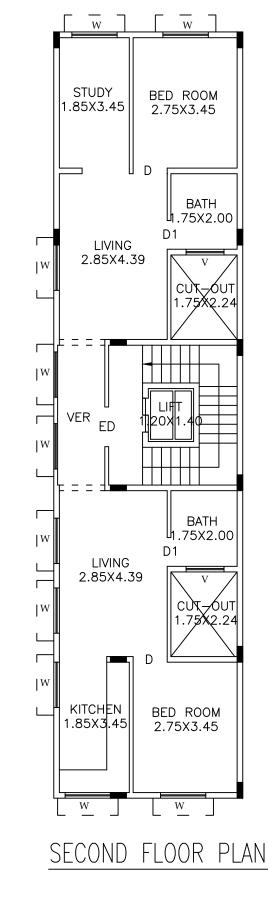
407.16

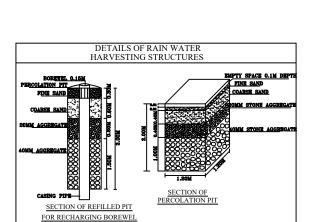
407.16

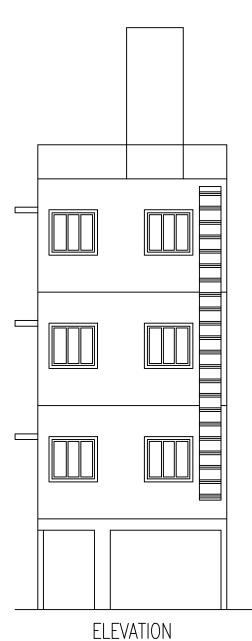


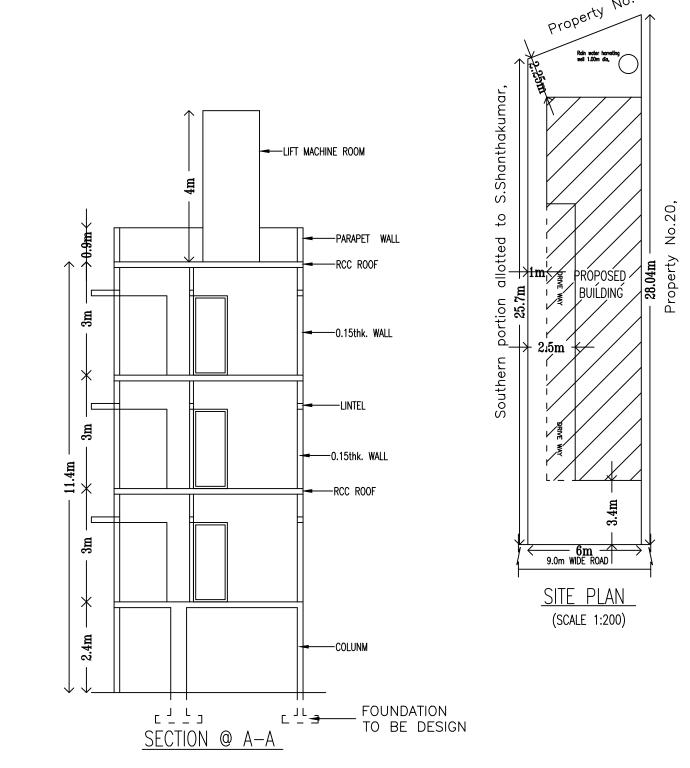












### Block USE/SUBUSE Details

Block Name	Block Use	Block SubUse	Block Structure	Block Land Use Category
S (KALAIVANI)	Residential	Plotted Resi development	Bldg upto 11.5 mt. Ht.	R

## Required Parking(Table 7a)

Block Name	Type SubUse	Area	Units		Car			
		Subose	(Sq.mt.)	Reqd.	Prop.	Reqd./Unit	Reqd.	Prop.
S (KALAIVANI)	Residential	Plotted Resi development	50 - 225	1	-	1	2	-
	Total :		-	-	-	-	2	3

#### Parking Check (Table 7b)

Vehicle Type	ſ	Reqd.	Achieved		
verlicie rype	No.	Area (Sq.mt.)	No.	Area (Sq.mt.)	
Car	2	27.50	3	41.25	
Total Car	2	27.50	3	41.25	
TwoWheeler	-	13.75	0	0.00	
Other Parking	-	-	-	52.74	
Total		41.25		93.99	

#### FAR &Tenement Details

Block	No. of Same Bldg Total Built Up Area (Sq.mt.)	Up Area	Deductions (Area in Sq.mt.) FAR Area   Ar				o Area		Total FAR Area	Tnmt (No.)
		Lift	Lift Machine	Void	Parking	Resi.	(Sq.mt.)			
S (KALAIVANI)	1	407.16	5.04	1.68	23.49	93.99	277.26	282.96	04	
Grand Total:	1	407.16	5.04	1.68	23.49	93.99	277.26	282.96	4.00	

# Block :S (KALAIVANI)

Floor Name	Total Built Up Area (Sq.mt.)	Deductions (Area in Sq.mt.)				Proposed FAR Area (Sq.mt.)	Total FAR Area	Tnmt (No.)
		Lift	Lift Machine	Void	Parking	Resi.	(Sq.mt.)	
Second Floor	103.05	0.00	1.68	7.83	0.00	93.54	93.54	01
First Floor	101.37	1.68	0.00	7.83	0.00	91.86	91.86	02
Ground Floor	101.37	1.68	0.00	7.83	0.00	91.86	91.86	01
Stilt Floor	101.37	1.68	0.00	0.00	93.99	0.00	5.70	00
Total:	407.16	5.04	1.68	23.49	93.99	277.26	282.96	04
Total Number of Same Blocks :	1							
Total:	407.16	5.04	1.68	23.49	93.99	277.26	282.96	04

#### SCHEDULE OF JOINERY:

BLOCK NAME	NAME	LENGTH	HEIGHT	NOS
S (KALAIVANI)	D1	0.76	2.10	06
S (KALAIVANI)	D	0.90	2.10	12
S (KALAIVANI)	ED	1.05	2.10	02

#### SCHEDULE OF JOINERY:

BLOCK NAME	NAME	LENGTH	HEIGHT	NOS
S (KALAIVANI)	V	1.00	0.70	06
S (KALAIVANI)	W	1.80	1.67	18

#### UnitBUA Table for Block :S (KALAIVANI)

FLOOR	Name	UnitBUA Type	UnitBUA Area	Carpet Area	No. of Rooms	No. of Tenement
GROUND FLOOR PLAN	U 01	FLAT	91.86	71.95	8	1
FIRST FLOOR PLAN	U 02	FLAT	37.52	33.52	4	2
	U 03	FLAT	37.52	33.25	4	
SECOND FLOOR PLAN	U 04	FLAT	91.86	71.95	8	1
Total:	-	-	258.76	210.67	24	4

#### Approval Condition:

This Plan Sanction is issued subject to the following conditions :

1.Sanction is accorded for the Residential Building at 2/1, No.2/1, Aga Abbas Ali Road, Ulsoor, Bangalore.
a).Consist of 1Stilt + 1Ground + 2 only.

2. Sanction is accorded for Residential use only. The use of the building shall not be deviated to any other use.

3.93.99 area reserved for car parking shall not be converted for any other purpose.4.Development charges towards increasing the capacity of water supply, sanitary and power main has to be paid to BWSSB and BESCOM if any.

5.Necessary ducts for running telephone cables, cubicles at ground level for postal services & space for dumping garbage within the premises shall be provided.6.The applicant shall INSURE all workmen involved in the construction work against any accident

/ untoward incidents arising during the time of construction.

7.The applicant shall not stock any building materials / debris on footpath or on roads or on drains.

The debris shall be removed and transported to near by dumning yard.

The debris shall be removed and transported to near by dumping yard.

8. The applicant shall maintain during construction such barricading as considered necessary to prevent dust, debris & other materials endangering the safety of people / structures etc. in

& around the site.
9.The applicant shall plant at least two trees in the premises.

10.Permission shall be obtained from forest department for cutting trees before the commencement of the work.

11.License and approved plans shall be posted in a conspicuous place of the licensed premises. The building license and the copies of sanctioned plans with specifications shall be mounted on a frame and displayed and they shall be made available during inspections. 12.If any owner / builder contravenes the provisions of Building Bye-laws and rules in force, the Architect / Engineer / Supervisor will be informed by the Authority in the first instance, warned in the second instance and cancel the registration if the same is repeated for the third time. 13.Technical personnel, applicant or owner as the case may be shall strictly adhere to the duties and responsibilities specified in Schedule - IV (Bye-law No. 3.6) under sub section IV-8 (e) to (k). 14. The building shall be constructed under the supervision of a registered structural engineer. 15.On completion of foundation or footings before erection of walls on the foundation and in the case of columnar structure before erecting the columns "COMMENCEMENT CERTIFICATE" shall be obtained. 16.Drinking water supplied by BWSSB should not be used for the construction activity of the building. 17. The applicant shall ensure that the Rain Water Harvesting Structures are provided & maintained in good repair for storage of water for non potable purposes or recharge of ground water at all times having a minimum total capacity mentioned in the Bye-law 32(a). 18.If any owner / builder contravenes the provisions of Building Bye-laws and rules in force, the

authority will inform the same to the concerned registered Architect / Engineers / Supervisor in the first instance, warn in the second instance and cancel the registration of the professional if the same is repeated for the third time.

19.The Builder / Contractor / Professional responsible for supervision of work shall not shall not

materially and structurally deviate the construction from the sanctioned plan, without previous approval of the authority. They shall explain to the owner s about the risk involved in contravention of the provisions of the Act, Rules, Bye-laws, Zoning Regulations, Standing Orders and Policy Orders of the BBMP.

20.In case of any false information, misrepresentation of facts, or pending court cases, the plan

sanction is deemed cancelled.

Special Condition as per Labour Department of Government of Karnataka vide ADDENDUM

1.Registration of

(HosadaagiHoodike) Letter No. LD/95/LET/2013, dated: 01-04-2013 :

Applicant / Builder / Owner / Contractor and the construction workers working in the construction site with the "Karnataka Building and Other Construction workers Welfare Board"should be strictly adhered to

2. The Applicant / Builder / Owner / Contractor should submit the Registration of establishment and list of construction workers engaged at the time of issue of Commencement Certificate. A copy of the same shall also be submitted to the concerned local Engineer in order to inspect the establishment and ensure the registration of establishment and workers working at construction site or work place.

3. The Applicant / Builder / Owner / Contractor shall also inform the changes if any of the list of workers engaged by him.

4.At any point of time No Applicant / Builder / Owner / Contractor shall engage a construction worker in his site or work place who is not registered with the "Karnataka Building and Other Construction workers Welfare Board".

Note:

1.Accommodation shall be provided for setting up of schools for imparting education to the children of construction workers in the labour camps / construction sites.2.List of children of workers shall be furnished by the builder / contractor to the Labour Department

2.List of children of workers shall be furnished by the builder / contractor to the Labour Department which is mandatory.
3.Employment of child labour in the construction activities strictly prohibited.
4.Obtaining NOC from the Labour Department before commencing the construction work is a must.
5.BBMP will not be responsible for any dispute that may arise in respect of property in question.

6.In case if the documents submitted in respect of property in question is found to be false or fabricated, the plan sanctioned stands cancelled automatically and legal action will be initiated.

	THOI GOLD WORK (GOVERAGE AREA)	
	EXISTING (To be retained)	
	EXISTING (To be demolished)	
ADEA OTATEMENT (DDMD)	VERSION NO.: 1.0.11	
AREA STATEMENT (BBMP)	VERSION DATE: 01/11/2018	
PROJECT DETAIL:		
Authority: BBMP	Plot Use: Residential	
Inward_No: BBMP/Ad.Com./EST/1410/19-20	Plot SubUse: Plotted Resi development	
Application Type: Suvarna Parvangi	Land Use Zone: Residential (Main)	
Proposal Type: Building Permission	Plot/Sub Plot No.: 2/1	
Nature of Sanction: New	City Survey No.: 2/1	
Location: Ring-II	Khata No. (As per Khata Extract): 2/1	
Building Line Specified as per Z.R: NA	PID No. (As per Khata Extract): 81-4-2/1	
Zone: East	Locality / Street of the property: No.2/1,Aga Al	bbas Ali Road,Ulsoor
Ward: Ward-090		
Planning District: 206-Indiranagar		
AREA DETAILS:		SQ.MT.
AREA OF PLOT (Minimum)	(A)	162.56
NET AREA OF PLOT	(A-Deductions)	162.56
COVERAGE CHECK		
Permissible Coverage area (75	,	121.92
Proposed Coverage Area (62.3	6 %)	101.37
Achieved Net coverage area ( 6	62.36 % )	101.37
Balance coverage area left ( 12	.64 % )	20.55
FAR CHECK		
Permissible F.A.R. as per zonin	ng regulation 2015 ( 1.75 )	284.48
Additional F.A.R within Ring I a	nd II ( for amalgamated plot - )	0.00
Allowable TDR Area (60% of Po	erm.FAR)	0.00
Premium FAR for Plot within Im	pact Zone ( - )	0.00
Total Perm. FAR area (1.75)		284.48
Residential FAR (97.99%)		277.27
Proposed FAR Area		282.97
Achieved Net FAR Area ( 1.74		282.97
Balance FAR Area ( 0.01 )		1.51
BUILT UP AREA CHECK	•	
- I - I - I - I - I - I - I - I - I - I		

PLOT BOUNDARY
ABUTTING ROAD

PROPOSED WORK (COVERAGE AREA)

#### Approval Date: 01/20/2020 7:30:45 PM

Proposed BuiltUp Area

Achieved BuiltUp Area

## Payment Details

Sr No.	Challan Number	Receipt Number	Amount (INR)	Payment Mode	Transaction Number	Payment Date	Remark
1	BBMP/37016/CH/19-20	BBMP/37016/CH/19-20	2838	Online	9705669065	01/20/2020 12:15:11 PM	-
	No.	Head			Amount (INR)	Remark	
	1	Sc	2838	-			

SIGNATURE
OWNER'S ADDRESS WITH ID

OWNER / GPA HOLDER'S


NUMBER & CONTACT NUMBER :
S.Kalaivani No.2/1,Aga Abbas Ali Road,Ulsoor
No.2/1,Aga Abbas Ali Road,Ulsoor

The Long

ARCHITECT/ENGINEER
/SUPERVISOR 'S SIGNATURE

Harinag.S.P #66, Dharmaraja Koil Street,
Shivajinagar. #66, Dharmaraja Koil Stre-

Shivajinagar. #66, Dharmaraja Koil Stre-1, Shivajinagar. BCC/BL-3.6/E:3384:09-10



PROJECT TITLE:
PLAN FOR PROPOSED RESIDENTIAL BUILDING AT NO.2/1,AGA ABBAS
ALI ROAD,BANGALORE

ASSISTANT DIRECTOR OF TOWN PLANNING (EAST

BHRUHAT BENGALURU MAHANAGARA PALIKE

The plans are approved in accordance with the acceptance for approval by

the Assistant Director of town planning (EAST ) on date: 20/01/2020

to terms and conditions laid down along with this building plan approval.

vide lp number: BBMP/Ad.Com./FST/1410/19-20

Validity of this approval is two years from the date of issue.

DRAWING TITLE: 738063688-20-01-2020 09-54-18\$\_\$20X84

SHEET NO: 1